### CFR 1216

Steve & Janna Moore Aart and Charlene Falk, Trustees





# A program of the Oregon Farm Bureau Foundation for Education Date: 4.14.2015

## Oregon Century Farm & Ranch Program Application

Type of designation	(please check one)	Century Farm	☐ Century Ranch	
<b>Press Contact</b>	(please check one)		icant & contact person (if different)	
		☐ YES, Applicar	nt only  \text{NO}	
(This give us permission to gi	ve members of the press	who request it your co	ontact information for possible articles	
about your farm or ranch)				
Legal owner / Applicant name AART L. FAUK & CHARLENT R. FAUR TR				
Legal owner / Applicant name				
Farm or Ranch Name (this is the name used in all publicity & marketing)				
LOUIS R. FALK AND ANNA FALK				
Mailing address of Legal O Redacted for Privacy	wner / Applicant		Redacted for Privacy	
Telephone	for Privacy	E-mail address	Redacted for Privacy	
Contact name (if different than legal owner) SHTRI & AART FALK				
Mailing address of contact/				
waning address of contact_				
Contact telephone	E-ma	ail address		
Location of farm or ranch (which is the subject of this application):				
County LINN				
	from nearest town	HAISEV	DW	
			) <u>k</u>	
Township <b>39</b> T 14	Range Range	3W	Section 9	
Address or physical location of the farm or ranch (which is subject of this application)				
	Redacted for	Privacy	i.	

(Continue application on next page)

Oregon Century Farm & Ranch Program Application - Continued
GPS (Global Positioning System) Coordinates, if known
Please attach a map or drawing showing the location of the eligible property within the context of the family farm or ranch.
Founder(s):
Original family owner(s) or founder(s) LOUIS R. FALK & ANNA FALK
Date (year) this farm or ranch was acquired by founder(s)
Who farms or ranches the land today?  AART & SHERI FALK  STEVE & JANNA MOORE  Relationship of applicant to original owner. Clearly explain lineage from original ownership documents to current applicant. (See Application Qualification #7)
How many acres were included in original farm or ranch?
How many acres are included today in the farm or ranch?
How many acres are in agricultural use today?
If the farm or ranch has ever been rented or leased, please explain the owner's role in this relationship. For example, is the owner actively involved in the management of the land?
History of crops or livestock raised on farm or ranch:
What were the early crops or livestock? Grain and Dairy
How did the crops / livestock / use of farm or ranch change over the years?  It has always been in production and had livestock Raised on the introduction of grass Seed Production changed in the 1950's Causing the taken to raise less feed for animals.  What are crops / livestock raised on the farm or ranch today?  Grass seed
beef

(Continue application on next page)

Application updated December 2014

#### Oregon Century Farm & Ranch Program Application - Continued

#### **History of buildings:**

Are any of the original buildings still in use?  $\square$  Yes  $\square$  No

When was the first house built? If it is still in use, describe the changes that have been made.

there is no orginal house on property.

What years were other structures built (examples: barns, silos, machine shops, coops, smokehouses, dryers, etc.). Describe the changes that have been made to them, including any demolition.

he don't have much information on this. There is several crutbuildings and a baken thought to have been built in the early 1900's.

### The family:

How many generations live on the farm or ranch today? 1

List names and birth years:

Muke Moore 1983 Andrew Moore 2009

### The family history narrative:

Submit two or three pages of family history narrative, including, but not limited to generational transfers of the farm or ranch. Please also submit historical & current photos of the property & family, if available. Do *not* send original documents as they will not be returned. Digital format photos (at highest resolution [300 dpi]) are particularly desirable, so that they may be used in publications, the program's database or the web site. Submitted information, including photos, will be deposited in the OSU Libraries – Special Collections & Archives Research Center for future reference. Please send digital photos included with your application to <a href="mailto:cfr@oregonfb.org">cfr@oregonfb.org</a> by May 1.

Type of information to include in your family history narrative:

- Where founder(s) may have moved from to farm or ranch
- Significant events in the family (births, deaths, marriages, etc.)
- Any major changes to operations (methods of production, etc.)
- Additional information on crops, buildings, other changes from the original farm or ranch
- Any special family farm or ranch stories you'd like to share, passing on techniques, interesting characters, & family folklore

(Continue application on next page)

### Oregon Century Farm & Ranch Program Application

Statement of Affirmation (FA1K) I, Steve and fanna Moore Aart & Charlene (Shen) Falk	,
hereby affirm and declare that the farm or ranch which I own at 26433 Kirk Rd.  Halsey OR., in the County of LINN	
has been owned by my family for at least 100 continuous years, as specified in the qualifications for the	
Century Farm & Ranch Program, on or before December 31 of the current calendar year. Further, I hereby	y
affirm that this property meets all other requirements for Century Farm or Ranch honors, including that the	3
farm or ranch has a gross income from farming or ranching activities of not less than \$1,000 per year for the	hree
out of the five years immediately preceding making this statement. I understand that the application mater	
will become property of the OSU Libraries – Special Collections & Archives Research Center and be made	
available for public use. By signing below, I understand that I am consenting to the use of both information and photographs.  Charles Fact J. John 5-1, 2015	
and photographs.	
Janna M Moore 5 - 1 - 2015 Shep 15 - 1 - 2015 Signature of Owner Date	
Certification by Notary Public	
State of Oregon County of Linn	
Be it remembered, that on this	
executed the within instrument and acknowledged to me that	ed
In Testimony Whereof, I have set my hand and affixed my official seal the day and year last above written	1.
OFFICIAL SEAL HILARY JANE NORTON NOTARY PUBLIC-OREGON  NOTARY PUBLIC-OREGON  My Commission Expires 6-17-2017	
COMMISSION NO. 481013 MY COMMISSION EXPIRES AUGUST 22, 2017  MY COMMISSION EXPIRES AUGUST 22, 2017	
Fees For office use only	
Application Fee (includes one certificate &	
Roadside sign, Note \$50 of this fee is non-refundable) \$250.00 Date Received	
, ion ( e) and ( ion ( ioo ( i	-amazoninahira
Additional Certificates (\$20 each) \$ Approved? \( \subseteq \text{Yes} \) No	
Additional Signs (\$200 each) <b>Total Enclosed</b> \$ 250 Authorization	
Oregon Century Farm & Ranch Program Coordi	 nator
Make checks payable to: Oregon Farm Bureau Foundation for Education	

### DEED RECORD.

10, 5/14	
Gaorge W. Drinkard, and wife	Filed on the 31st day of Dec. 1907
Louis R. Falk	at
4.	Grant Froman County Recorder.
This indenture Witnesseth, That George W. and	
Thirty-Eight Hundred	DOLLARS
Louis R. Falk paid, have bargain	ned and sold, and by these presents do bargain. sell and convey unto the following described premises, to-wit:
The south east Quarter of Section Nine (G)	À Township Fourteen (14) South of range Three
(3) west of the Willsmtte Meredian, Oregon, o	
more or less, and situated in Linn County Stat	
State of the state	o or oregar,
	,
	•
TO HAVE AND TO HOLD the said premises, with their app	Louis R. Falk.
heirs and assigns forever. And I	the said George W. Drinkard,
do hereby covenant to and with	the said Louie R. Falk,
incumbrances, and that I will warrant and defend the st	e owner in fee simple of said premises, that they are free from all
IN WITNESS WHEREOF, I have hereunto set my	hand and seal this 30th, day of December 190 7
Done in Presence of	George W. Drinkard (Seal)
J. M. Porter	Pearl D. Drinkard Seals
Wa.M. Stowart	(Seal)
STATE OF OREGON.  County of Linn   ss. On this, the 30th	day of De cember A. D. 1907, personally came before
me, a Notary Public in and for said county,	the within named George W. Drinkerd
and Pearl D. Drinkard his wife, to n	ne known to be the identical persons described in and who executed
the foregoing conveyance, and acknowledged to me that they exe	cuted the same freely and for theorises and nurnoses therein named.
without bed ged to me that she executed the some freely and without	outeramination separate and uport from her said buobant,
Witness my hand and Official Seal	this 30th day of December .4. D. 190 7
	Wm. M. Stewart
( L. S. )	Notary Public for Oregon.
5716 DE	EED.
AnthonyA. Bender and wife )	Filed on the Slat day of Dec. 1907.
Deed to	at 9 o'clock 26 minutes A.M.
John Beader and wife	Grant Froman County Recorder.
This Indenture Witnesseth, That Anthony A	Bender
and Magalons M. Sander,	his wife, for the consideration of the sum of DOLLARS,
to paid, have bargain	ed and sold, and by these presents do bargain, sell and conney unto
John Bender and Theresia Bender, his wife,	the following described premises, to-wit:
Beginning at the Southeest corner of the Don	ation Land Claim of George W. Bilyeu and wife,
in Thumship ten (10) South, Range one (1) East	of the Willamette Meridian, in Linn County,
Oregen, and running thence East 133.01 1/3 rod	s, thence North 30,00 rods, thence East 69.00
rods, thence North 75.08 rods, thence West 122	
	ce of beginning, thence South 50.00 rods to the
place of beginning, containing 90.64 acres, mo	그렇게 되는 이번 이번 생활하다. 그는 네가 이 그가 먹는데 나는 사고, 이 나는 그 전혀 🛊
TO HAVE AND TO HOLD the said premises, with their appu	the said Anthony A. Bender,
do hereby covenant to and with	the said grantees,
the the incumbrances, and that I will warrant and defend the sa	owner in fee simple of said premises, that they are free from all
IN WITNESS WHEREOF, We have hereunto set OUR ha	
Done in Presence of	Anthony A. Bender
It is itematic	Magdal ens M. Bender
	(Soul)
STATE OF OREGON.	The control of
	lay of December 4. D. 190 7, personally came before
me, a Lotter, Public in and for said county, to and his wife, to m	he within named. Anthony A. Bonder e known to be the identical person Adescribed in and who executed
the foregoing conveyance, and acknowledged to me that . ANOY executed	suted the same freely and for the uses and purposes therein named.
Mile and the contract of the c	onto ramination reparate and apart from her said husband
The state of the s	Communication of Communication
Witness my hand and Officeal seak th	om or confinition from angune
Ethness my hand and Official and th	is 11th day of Becamber 4. D. 290 7

The south east Quarter of Section Nine (9) in Township Fourteen (14), South of Range Three (3) West of the Willamette Meridian, Oregon, containing One Rundred and Sixty (160) acres, more or less, and situtated in Minn County, State

to applicate This Deed is intended to release and transfer all of the interest of one of the heirs at law to another of the heirs at law of the Estate of Louis R. Falk, Deceased, Case No. 8710, in the County Court, State of Oregon, for the County of Linn.

To Have and to Hold the same unto the said Louis R. Falk, and Ina Falk, husband and heirs and assigns forever. Witness their hand a and seal a this STATE OF OREGON.

County of Multa auch On this 21 9 day of October , 19 TT, before me, the undersigned, a Notary Public in and for said County and State, personally appeared the within named Ardella Reese and Bugene Reese, wife and husband

. Delta who see known to me to be the identical individual a described in and who executed the within instrument, and acknowledged to me that they executed the same freely and voluntarily. IN TESTIMONY WHEREOF, I have hereunto set my hand and seal

the day and year last above written.

My commission expires Notary Public for Oregon

certify that the within instru-

STATE OF OREGON,

DUITCLAIM DEE

KNOW ALL MEN BY THESE PRESENTS, That Delmar G. Falk, a single person, as
one of the heirs at law of the Estate of Louis R. Palk, Deceased in consideration of Ten and no/100 (\$10,00) Dollars,
in consideration of Tan and no no that the total notation of the notation of t
and other valuable considerations
to him neid by Louis R. Falk as one of the heirs at law of the Estate of Louis
R. Falk, Deceased, and Ine Falk, his wife.
do hereby remise, release and forever QUITCLAIM unto the said Louis R. Falk and ins Kalk,
husband and wife and assigns
all his right, title and interest in and to the following described real property, with the tenements,
hereditaments and appurtenances, situated in the County of Linn , State of Oregon,
bounded and described as follows, to-wit:

A one-minth (1/9) interest and share in and to the real property, described as follows:

The south east Quarter of Section Nine (9) in Township Fourteen (14), South of Range Three (3) West of the Willamette Meridian, Oregon, containing  $\mathbf{0}_{n}\mathbf{e}$ Hundred and Sixty (160) acres, more or less, and situated in Linn County, State of Oregon.

This deed is intended to release and transfer all of the interest of one of the heirs at law to another of the heirs at Law of the Estate of Louis R. Falk, Deceased, case no. 8710, in the County Court, State of Oregon, for the County of Linn.

To Have and to Hold the same unto the said Louis R. Falk and Ina Falk, husband and their heirs and assigns forever.

Witness his hands and seals this Sixth day of September

(SEAL)

STATE OF OREGON,

On this 6th day of September , 1955, before me, the undersigned, a Notary Public in and for said County and State, personally appeared the within named Delmar O. Falk, a single person .... who is

(DON'T USE THIS

FOR RECORDING

TIES WHERE

known to me to be the identical individual .... described in and who executed the within instrument, and acknowledged to me that had executed the same freely and voluntarily. IN TESTIMONY WHEREOF, I have hereunto set my hand and affixed my official seal the day and year last above written.

Notary Public for Oregon. My Commission expires June 30, 1987

### QUITCLAIM DEED.

DELLAR OF FAIK

LOUIS A. FALK

INA FAIK

AFTER RECORDING RETURN TO

STATE OF OREGON,

County of Linn

I certify that the within instrument was received for record on the 25th day of October , 19 55. at 4:40 o'clock? •M., and recorded in book 245 on page 639

Record of Deeds of said County. Witness my hand and seal of

County affixed.

There E. Hoors County EMMA-Recorder

### Linn County Assessor's ORKitty LEDGER Map and TL: 14S03W0900 00601

**Account: 940429** 

Legal Code Acres 55204 88.67

Parcel 2, Partition Plat 2011-36, Linn County, Oregon C.S. 25424

Voucher: 1144096 ASSESSOR'S FILE

2013-00675 11/15/2013

2014 Roll MAILING NAME MapTL: 14S03W0900 00601

T Note:

POST OFFICE REQUEST

Voucher: 494032 CLERK

2011-13530

11/28/2011

2012 Roll

**SEGREGATION - TO** 

MapTL: 14S03W0900 00601

Owners:

---- Add -- FALK AART L TRUSTEE OWNER

---- Add -- FALK CHARLENE R TRUSTEE OWNER

T Note:

TARGET SHEET, DN2011-36 C.S. 25424 FILED: 9-27-11 DEED REFERENCE

IS DN2011-6880

End

# **Century Farm Application**

May 1, 2015

1.) Parcel Consideration:

Falk Property

Redacted for Privacy

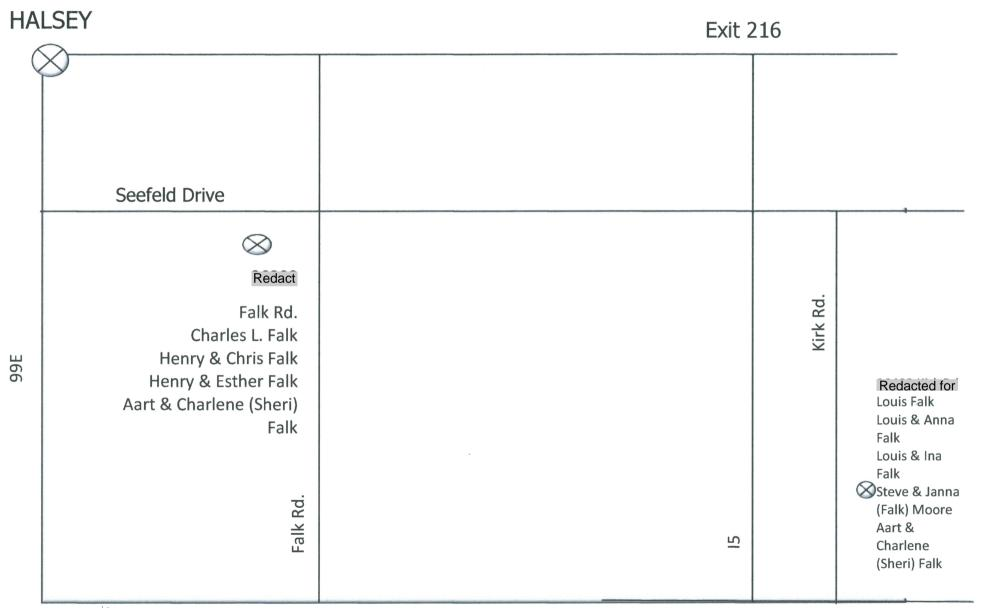
2.) Parcel Consideration:

Falk Property

Redacted for Privacy

Charles Ludwig Falk bought parcel #1 in 1903. His son Louis R. Falk Sr. bought parcel #2 in 1907. You will find our applications attached for your consideration. These parcels are approximately 3 miles apart, located southeast of Halsey, Oregon.

Aart & Charlene (Sheri) Falk Steve & Jana (Falk) Moore.



LakeCreek Drive

4-20-2015

Louis R. Falk Sr. bought the farm in 1907. He married Anna Falk in 1909. They raised their 9 children on this place. (See pictures attached of children). The children were: Ava, Edna, Charles, Luella, Ardella, Betty Jean, Louis, Delmer, and Stanley.

At the turn of the Century, Louis and Anna Falk grew lots of corn, plowed with horses, and had all the farm animals of the time. The 1930 census listed Louis' occupation as farmer, dairy and grain. November 1935 the local paper, The Brownsville Times listed \$150 damages to the corn dryer, with the assistance of neighbors the fire was extinguished before the entire building and 1000 bushels of corn in the dryer were consumed.

In the 1940 US Census it stated they lived on an owned farm valued at \$6700. When Louis Falk Sr. died in 1955 at his farm, his obituary stated he had lived in the Willamette Valley for 51 years. He had farmed in the Halsey area his entire adult life.

The Falk Family have been known for their ability to grow crops, raise livestock, and built things from both wood and metal. Food is an important part of their lives. Many generations are remembered for their good cooking, smoked meat, and big gardens. Abundance of food at the dinner table is what friends and neighbors recalled. Good cooks in the family are legendary.

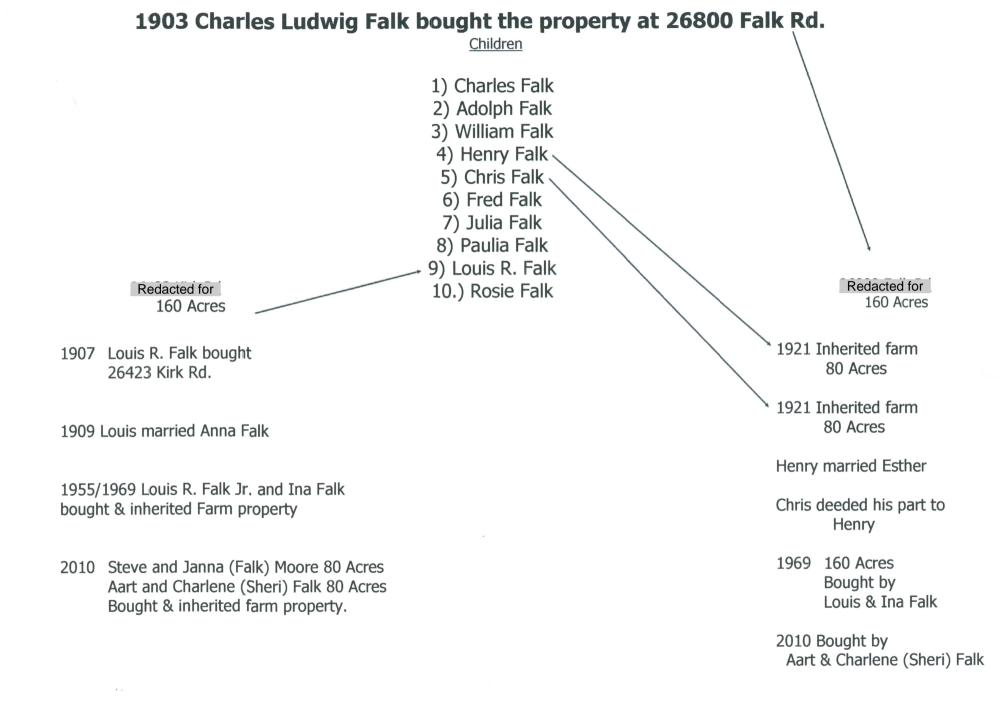
You cannot mention the Falk name without people associating it with an avid hunting and fishing history. Deer, pheasants, ducks, elk, and all kinds of fishing.

After returning from World War II Louis R. Falk Jr. and his wife Ina bought part and inherited part of the farm in 1955 and 1969. They raised ryegrass on the land. In the late 1950's Interstate 5 went through ½ mile west of this

farm. It changed the landscape forever. Wildlife patterns changed, water flow drainage ditches were re-routed, and the driving of fast uninterrupted traffic was fascinating to watch. The current light advertisements have lit up our Halsey exit 216 at night and have become a landmark. During Harvest the night lights were always associated with one more round completed as you headed North in the field.

The fruit trees (apple and pear) planted by Louis and Anna Falk still produce fruit for great Grandson Mike Moore and great great grandson Andrew Moore who currently live on the farm.


The original 160 acres still raises ryegrass and is currently owned by Steve and Janna Moore, Aart and Charlene (Sheri) Falk.



# Century Farm Application



Looking East from I-5 you can see the Falk Barn and surrounding landscape. Grapes are shown growing in the foreground.



The 2015 Ryegrass crop is growing on the 160 acres that the family has farmed since 1907.



The little building to the right was built from recycled wood from the Kirk School and several other old buildings in the Halsey area.



Falk Barn front view. Not sure of building date.

#### Redacted for Privacy



Looking Northeast.



Fruit trees that have been enjoyed by several generations.



Family history says that Louis R. Falk Jr.'s sister brought this redwood tree from California and planted it in the yard. Probably in the 1940's.




Hay rake used by the Falk Family for farming, currently used in the yard landscape.



Oil Shed.



Falk Barn hay slide.



Loft of Barn.



Current cattle pasture.



Looking East towards Brownsville foothills.



Taken from the hay loft.

Louis Pheinhart and Anna Falk



A. +1 Contant Grandma Falk -1044





Louis + Betty Jean Falk-1929 Feeding the Ducks

> This engine 15 Old Pete

