## CFR 0583

James O. Johnson

APPLICATION FOR CENTURY FARM HONORS Deadline for Filing Application - May31, 1997

(Please print or type) Telephone:Redacted for Privacy
Your Name James C. Johnson
Your Address Redacted for Privacy (Street, Route or Box #, City, Zip, County)
Location of Farm Wasco County, see enclosed map 6352 Roberts Mrk To qualify as a Century Farm, a farm must have a gross income from farm use of not less than \$1000 per year for three out of the five years immediately preceding application for Century Farm honors. Does your farm meet this qualification? yes
Name of family member(s) who was founder or original owner of farm: <u>Joel C. Johnson</u> Founder gained ownership of farm in (year) <u>1888 &amp; 1891</u> (Attach verifying documentation, see Rule 9)(2 Loc MTONS of CP)
Founder came to Oregon from <u>Maine by ship: then Idaho</u> Who farms the land today? <u>James Q. Johnson and son, Steven Q.</u> Relationship to original owner <u>Great Grandson</u> Are any of the original buildings still in use? <u>cne</u> If yes, which ones? <u>Storagewshed</u>
If you know crops or livestock raised on farm one hundred years ago, please list <u>horses, cattle, sheep and grain</u> What do you raise on the farm today? <u>Livestock and grain</u>
How many generation live on the farm today? fifth generation Please list names Steven Q. Johnson
Do you declare that the statements made above are accurate and correct to the best of your knowledge? <u>yes</u> Signature of Owner Please return forms to: Century Farm Program, Oregon Historical Society, 1200 S. W. Park Ave., Portland, OR 97205 Telephone (503) 306-5215
ACK JULY 2 1997 (B) CFR0583

EVAS CO

### OREGON HISTORICAL SOCIETY PORTLAND, OREGON

CENTURY FARM APPLICATION JOEL C. JOHNSON

JOEL C. JOHNSON SAILED FROM MAINE IN 1857, AROUND THE 'HORN' TO PORTLAND, OREGON. RESEARCH REVEALS THAT HE WAS IN CENTERVILLE, IDAHO DURING THAT PERIOD'S GOLD RUSH. HE OWNED MINING CLAIMS AND WAS IN PARTNERSHIP IN A PROPRIETORSHIP OF A MERCANTILE STORE (1864.) HE SOLD MOST OF HIS CLAIMS AND HIS INTEREST IN THE STORE IN 1867. HE PURCHASED PASSAGE BY STAGECOACH TO CHEYENNE, WYOMING, THE NEAREST RAILROAD HEAD. THE PASSENGER HAD TO HAVE A FIREARM AND AMMUNITION TO PURCHASE A STAGECOACH TICKET. HE THAN TRAVELED BY TRAIN TO MAINE.

JOEL MARRIED ELLLEN CROCKETT (1868)UPON ARRIVAL IN MAINE AND LEFT VIA SHIP TO THE ISTHMUS OF PANAMA AND THEN BY SHIP TO SAN FRANCISCO, THEN ON TO PORTLAND, OREGON. THEY SETTLED IN SALEM, OREGON AND LATER MOVED TO THE DALLES WHERE HE HOMESTEADED THE RANCH AND FARMED UNTIL HIS DEATH IN 1903.

JOEL AND ELLEN JOHNSON HAD TWO BOYS, JAMES C. AND CLYDE, AND TWO GIRLS. LYDA AND GRACE. CLYDE DIED AT AN EARLY AGE (5) JAMES C. AND BOTH GIRLS HOMESTEADED IN THE SAME AREA. JAMES C. JOHNSON MARRIED A NEIGHBOR GIRL, MARY BELLE ALLEN, AND HAD TWO BOYS, RALPH Q. AND DEAN V. JOHNSON. JAMES C. FARMED THE HOMESTEAD, EXPANDED THE ACRES AND BUILT MOST OF THE BUILDING. HE FARMED THE RANCH UNTIL HIS DEATH IN 1929.


RALPH Q. JOHNSON FARMED THE RANCH UPON HIS FATHER'S DEATH, WHICH WAS FROM 1929 THROUGH THE DEPRESSION. HE MARRIED A LOCAL GIRL, GRACE IRENE READ, AND HAD ONE SON, JAMES Q. JOHNSON. NOTEWORTHY IS THAT JOEL C. AND CLYDE WERE BURIED IN A TIMBER CULTURE ON ONE OF THE ORIGINAL HOMESTEADS AND WERE MOVED FROM THAT SITE TO THE ODD FELLOWS CEMETERY IN THE DALLES BY JAMES C. AND HIS SON RALPH WHEN ELLEN C. (JOEL'S WIFE) DIED IN 1908.

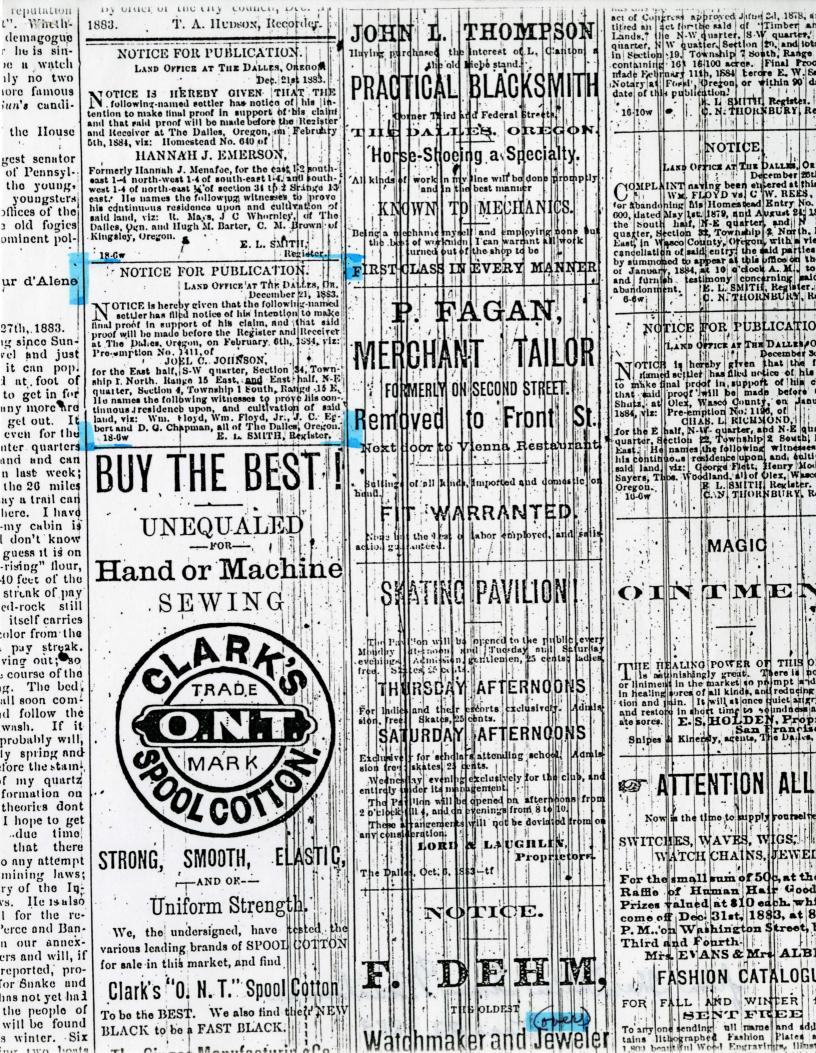
JAMES Q. JOHNSON FARMED THE LAND UPON HIS MARRIAGE (1951)TO MARION M. GALLA, AND THEY HAVE SIX CHILDREN. JAMES Q. AND MARION MADE MANY IMPROVEMENTS. JAMES Q. AND MARION HAVE RENTED THE FARM TO THEIR OLDEST SON, STEVEN Q. JOHNSON WHO RESIDES AT THE FARM AT THIS TIME.

THUS: JOEL C. JOHNSON, ORIGINAL HOMESTEADER. JAMES C. JOHNSON, HOMESTEADER AND SECOND GENERATION. RALPH Q. JOHNSON, THIRD GENERTION JAMES Q. JOHNSON, FOURTH GENERATION STEVEN Q. JOHNSON, FIFTH GENERATION

FURTHER INFORMATION MAY BE OBTAINED IN "HISTORY OF OREGON", PUBLISHED 1922, VOL.II, PAGE 468.

PLEASE FIND ENCLOSED SECTIONAL MAPS LOACATING THE HOMESTEADS, ARTICLE IN "THE TIMES MOUNTAINEER" DATED DECEMBER 22, 1883, COPIES OF THE HOMESTEAD AND PATENT FROM THE US GOVERNMENT, AND NOTARY PUBLIC SATEMENT.





from The Dollar Times Mountaineer Dec. 22, 1883

TATIST IS AND VIERD IN ALCONT TO A TATEST

10070

### and the

1025 ....

### UNITED STATES to Josl C. Johnson ?? .

.....

Filed for Record\_\_\_\_June 4th, 1904.

## THE UNITED STATES OF AMERICA.

Certificate No.

Le

To all to Whom these Presents shall Come-GREETING:

WHEREAS, Joel C.Johnson, of Wasco Rounty, Oregon.

the East half of the South west quarter of Section thirty-four in Township One North' and the east half of the north east quarter of Section four in Township One South of Range fifteen, east of the Willamette Meridian, in Oregon, containing one hundred and forty eight acres and ninety seven hundredths of an acre

according to the Official Plat of the Survey of the said Land, returned to the General Land Office by the Surveyor General, which said Tract s hays. been purchased by the said.....

Joel C .Johnson

and to .... **D1a**....heirs and assigns lorever; subject to any vested and accrued water rights for mining, agricultural, manufacturing or other purposes, and rights to ditches and reservoirs used in connection with such water rights as may be recognized and acknowledged by the local customs, laws and decisions of Courts, and also subject to the right of the proprietor of a vein or lode, to extract and remove his ore therefrom, should the same be found to penetrate or intersect the premises hereby granted, as provided by law. And there is reserved from the lands hereby granted, a right of way thereon for ditches or canals constructed by the authority of the United States.

IN TESTIMONY WHEREOF, I,.... QROXOR CLOXOLORD, President of the United States of America, have caused these Letters to be made Patent, and the Seal of the General Land Office to be hereunto affixed.

Given under my hand, at the City of Washington, the ..... sixth

By----- X.Nokean

BY THE PRESIDENT: .... Grover Cleveland

the one hundred and .... trolth

1. M. A. Sall

Recorded Vol.

Recorder of the General Land Offices

the East half of the South west quarter of Section thirty-four in Township One Rorth?

and the east half of the notth east quarter of Section four in Township One South of Range rifteen, east of the Willemette Waridian, in Gregon, containing one hundred and forty sight acres and ninety seven hundredths of an acre.

according to the Official Flat of the Survey of the said Land, returned to the General Land Office by the Surveyor General, which said Tracts ha. 7.2. here purchased by the said ......

NOW, KNOW YE, That the United States of America, in consideration of the presiders, and in confo 

of the proprietor of a vela or lode, to extract and remove his are theretron, should the same be found to penetrate or intersect the previses hereby granted, as provided by law. And there is reserved from the lands IN TESTIMONY WHEEEOF, 1, ... GRONNE DINNELLOF, 1, ... GRONNE DINNEL DING Could be could be could be found the Seal of States of America, have caused them Letters to be could Potent, and the Seal of

28 May 1997 Day co Co. Clerk's office Microfilm Book 29 of Patento - page 141

UNITED STATES to Joel C. Johnson

Filed for Record

T.	)	¢	71 .			5 mile 3th, 1903	
Che	United	States of	<b>M</b> merica	to all to whom	these Presents	shall come-Greeting:	

approve 20th May 1862 To secure homesteads to actual settlers on the Publb Domain and the acts supplemental thereto, the claim of

the status status and duly consummated in conformity to law for threat half of the southwest quarter and the west half of the southwest quarter of Section twenty six in Township One Borth of Range Fifteen, East

of the Willamette Meridian in Oregon, Containing one hundred and sixty acres.

according to the official plat of the survey of the said land returned to the General Land Office by the Surveyor General. **UCILI ALLOW DE,** That there is therefore granted by the United States unto the said......Joel.C.Johnson..... the tract of land above described: TO HAVE AND TO HOLD the said tract of land, with the appurtenances thereof unto the said......Joel.C.Johnson...... and to.his.....heirs and assigns forever; subject to any vested and accrued water rights for mining, agricultural, manufacturing or other purposes; and rights to ditches and reservoirs used in connection with such water rights as may be recognized and acknowledged by the local customs, laws and decisions of Courts; and also subject to the right of the proprietor of a vein or lode to extract and remove his ore therefrom, should the same be found to penetrate or intersect the premises hereby granted, as provided by law. And there is reserved from the lands hereby granted, a right of way thereon for ditches or canals constructed by the authority of the United States.



14-4. A. + - + 32 -

Townsend

Recorder of the General Land Office.

ANT STRATESTA

2

0

and the affer the first and some state

RECORDED: Vol. 3 ..... Page-474

By the President, \_\_\_\_ Renjamin\_Harrison\_\_\_\_\_

### UNITED STATES to ...... Arth Calabaran .....

Che United States of America to all to whom these Presents shall come-Greeting.

Spligtereds, There has been deposited in the GENERAL LAND OFFICE OF THE UNITED STATES

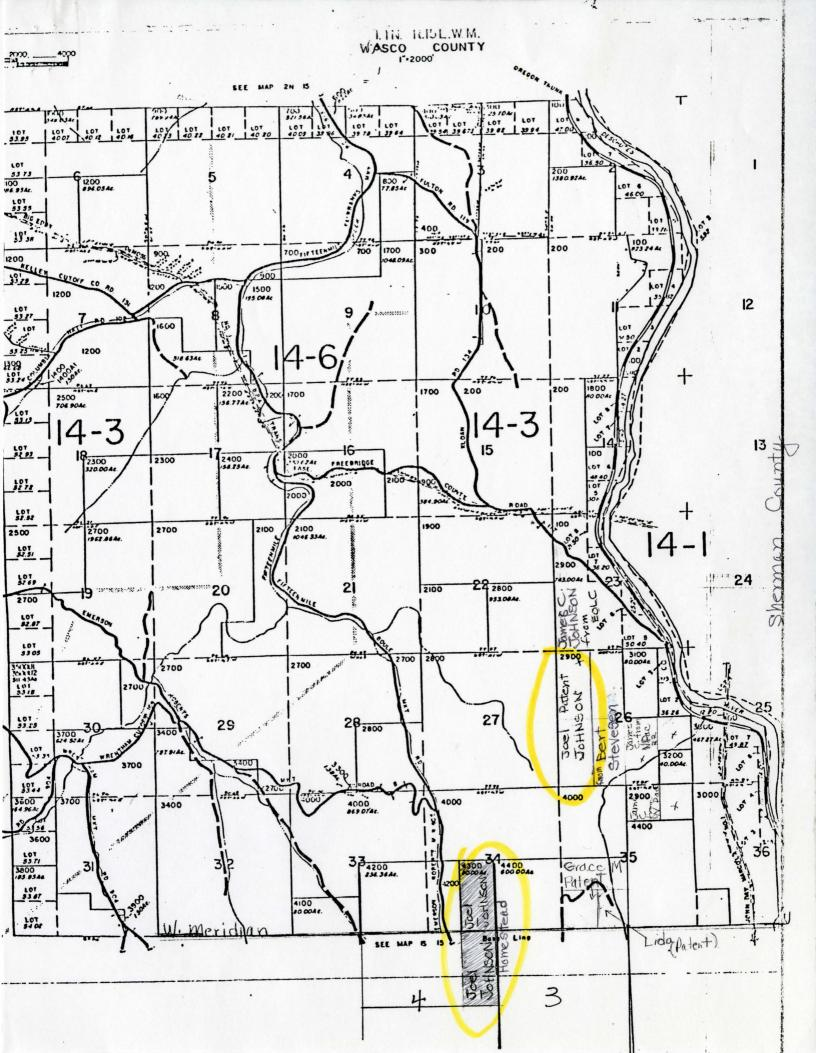
approve 20th May 1862 to secure homesteads to actual estilere on the Fablb

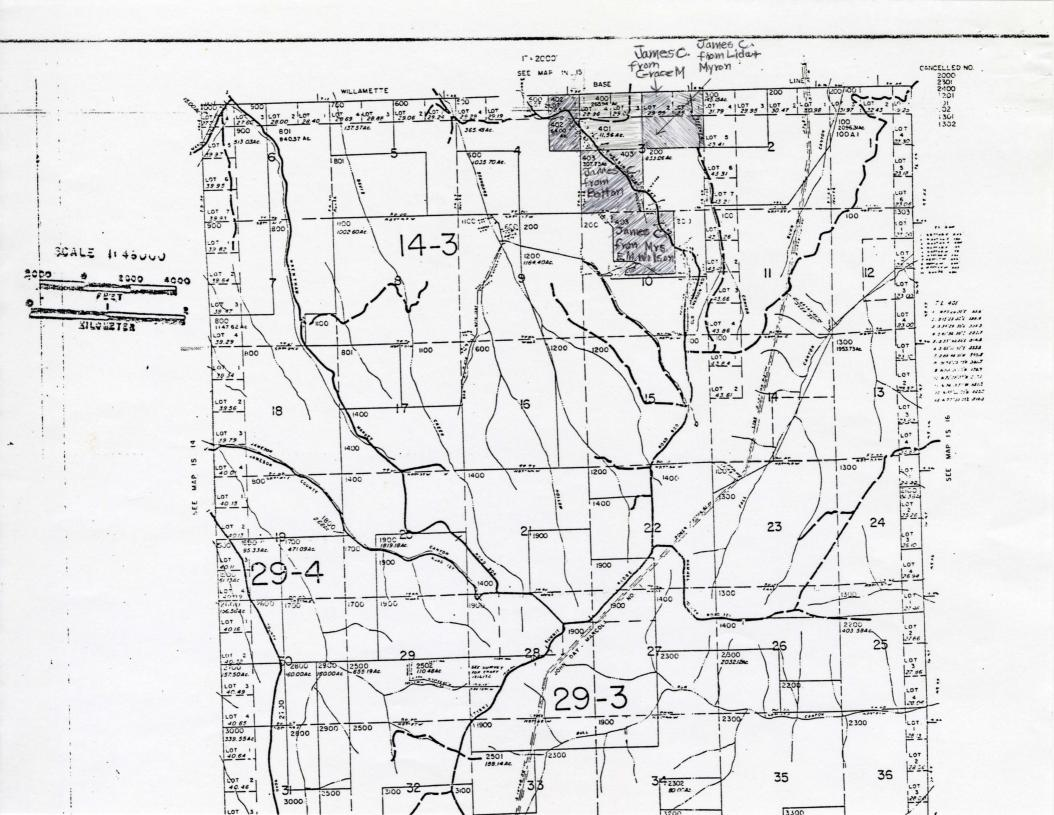
seconding to the official plat of the survey of the said land returned to the General Land Office by the Surveyor General.

GIVEN ENDIRE MY HAND, at the City of Washington, the Avents

28 May 1997 Dasco Co Clerk's office Microfilm - Book 30 of ( Vatente

page 266





STATEMENT FORM I, hereby affirm and declare that the farm which I own at One R The Dalles 1.00 mit in County, shall have been owned by my family as specified in Rule 2 of the RULES FOR 1997 CENTURY FARM PROGRAM for at least one hundred years by no later that December 31, 1997. Tomes theto Signature -----Acknowledgement- for use of Notary Public-----State of Oregon County of Wasco Be it remembered, that on this 29th day of May 1997, before me, the undersigned, a Notary Public in and for said County and state, personally appeared the within named James Q Johnson known to me to be the identical individual described in and who executed the within instrument and acknowledged to me that he executed the same freely and voluntarily. In Testimony Whereof, I have set my hand and affixed my official seal the day and year last above written. OFFICIAL SEAL M J DAVIS NOTARY PUBLIC - OREGON COMMISSION NO. 036505 Public for Oregon Notary MY COMMISSION EXPIRES AUG. 6, 1998 My Commission Expires 8-6-98 manna



# OREGON HISTORICAL SOCIETY AT the oregon history center

I200 S.W. PARK AVENUEPORTLAND, OREGON 97205-2483503/306-5200 TELEPHONE503/221-2035 FACSIMILE503/306-5194 TDD

July 2, 1997

Mr. James O. Johnson Redacted for Privacy

Dear Mr. Johnson:

We wish to acknowledge receiving your application for Century Farm honors. We have reviewed the application and find it complete, and wish to express our congratulations to you and your family on receiving Century Farm status for the historic JOEL C. JOHNSON FARMS founded in 1888 & 1891. If you wish, you may now post an official Century Farm sign on your property. The signs are available from the following source:

Traffic Safety Supply Co. Att'n: Myron Boyer 2324 S E Umatilla Street Portland, OR 97202 Tel. (503) 235-8531

Typically, we coordinate the presentation of caligraphed Century Farm certificates with the Wasco County Historical Society who conduct a fall meeting and program. Alternatively, if you wish to have a family reunion or private ceremony, we can arrange to have the certificate available after mid July. Please let me know of your preference.

Sincerely,

Ron Brentano, Coordinator Century Farm Program

Incorporating The Battleship Oregon Museum, the Museum Store, Oregon Folk Arts Program, Oregon Geographic Names Board, Oregon Heritage Tourism Resource Center, Oregon Historical Society Affiliates Program, Oregon Lewis & Clark Heritage Foundation, Oregon Lewis & Clark Trail Committee